# Transport Canada's National Aerial Surveillance Program

**March 2**022

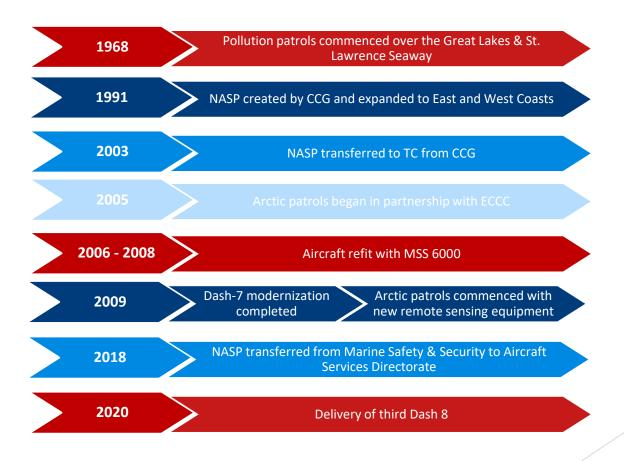


#### **OVERVIEW**

- 1. Background
- 2. Partnerships
- 3. Objectives
- 4. Our Fleet Locations
- 5. Our Aircraft
- 6. 2020-2021 Area Coverage
- 7. Sensor Suite
- 8. Tasking of the Aircraft
- 9. Flight Priorities
- 10. Flight Limitations
- 11. Prevention
- 12. Preparedness
- 13. Responses
- 14. Live-streaming Video
- 15. Future Initiatives



#### **BACKGROUND**



### AIRCRAFT SERVICES DIRECTORATE

- Internal aviation service provider since 1936
- ▶ 44 Aircraft, 325 Staff, 15 Bases across Canada, \$55M in business per year
- Services provided are much cheaper for the government than contracting with industry
- Under Canadian Aviation Regulations, considered an:
  - Air Operator Certificate (AOC)
  - Approved Maintenance Organization (AMO)
  - Approved Engineering Organization (AEO)
  - Approved Training Organization (ATO) maintenance)

# **PARTNERSHIPS**



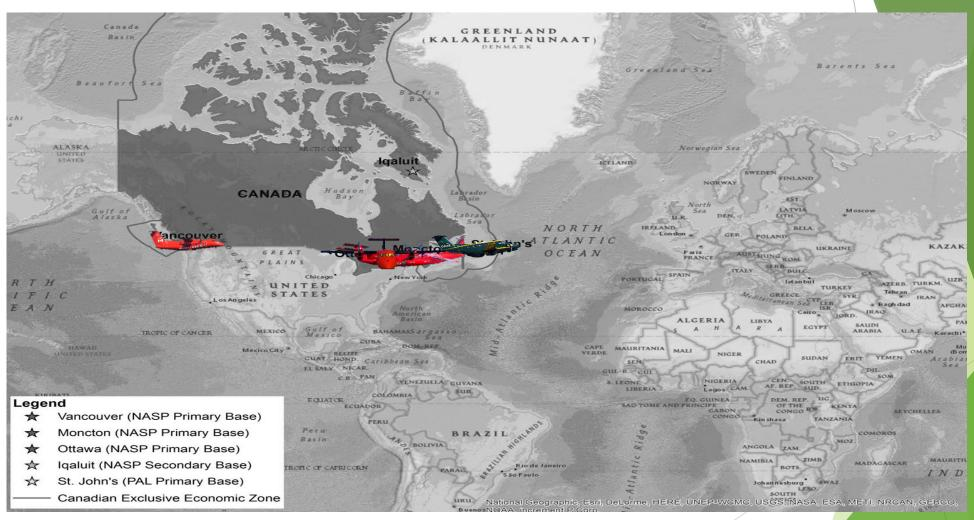
## **OBJECTIVES**



### PROGRAM FUNDING




#### **OUR FLEET LOCATIONS**



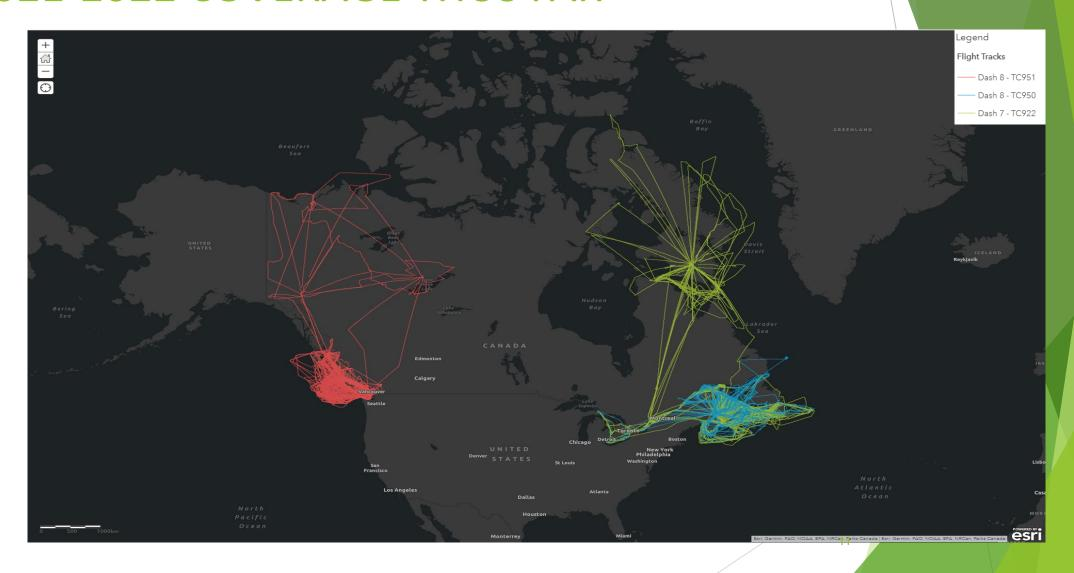
#### EAST AND WEST COAST AIRCRAFT



#### **ARCTIC AIRCRAFT**



### 2021-2022 COVERAGE THUS FAR



#### **SENSOR SUITE**

#### Maritime Security Surveillance (MSS) 6000


2.

5.

1.

SLAR

EO/IR



3.

6.

IR/UV

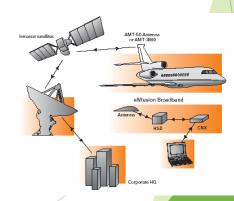
4.



Cameras



AIS




SATCOM

# QUESTIONS?

# **LOCATION OF SENSORS**



# LOCATION OF SENSORS



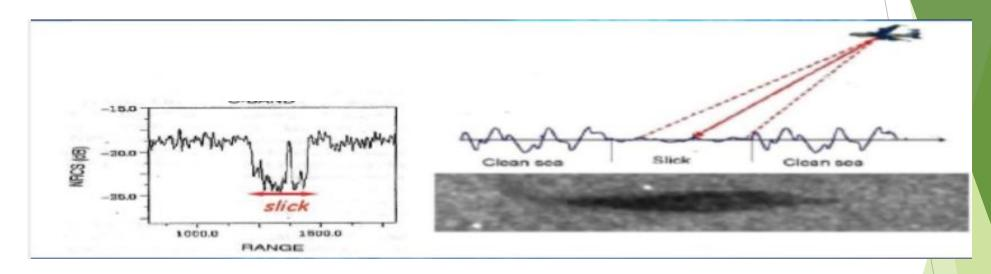
# LOCATION OF SENSORS



# LOCATION OF OPERATORS

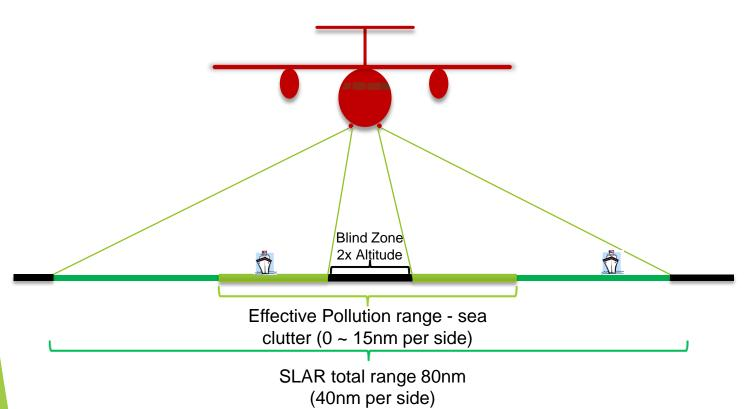


# 1. Side Looking Airborne Radar (SLAR)



- Primary sensor for anomaly and target detection
- Active sensor
- Pollution detection range: 30 nm
- Insensitive to weather and light conditions
- Resolution: 60m x 60 m
- Mapping: Spills over a large area

## 1. SLAR






# 2. Digital Still & Video Camera Systems





# 2. Digital Still & Video Camera Systems



#### **GPS Annotated Data:**

Date: 2007-01-29

• Time: 16:09:03

Latitude: N44°58.40

• Longitude: W066°24.31

Altitude: 590 ft


Heading: 46.2°

Mission #: TC950\_015

• Image # : 0024

# 2. Digital Still Camera - Documenting Pollution

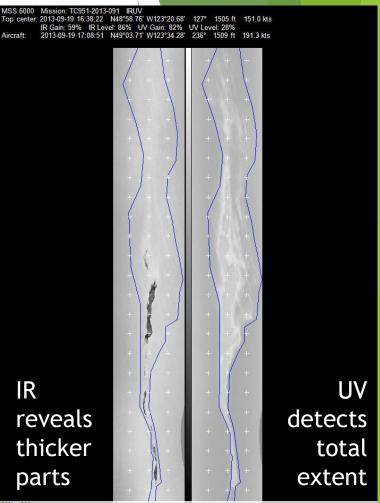




### 3. IR/UV Line Scanner


- Very narrow swath
- High resolution (based on altitude)
- UV total spatial extent
- ▶ IR thicker parts of spill



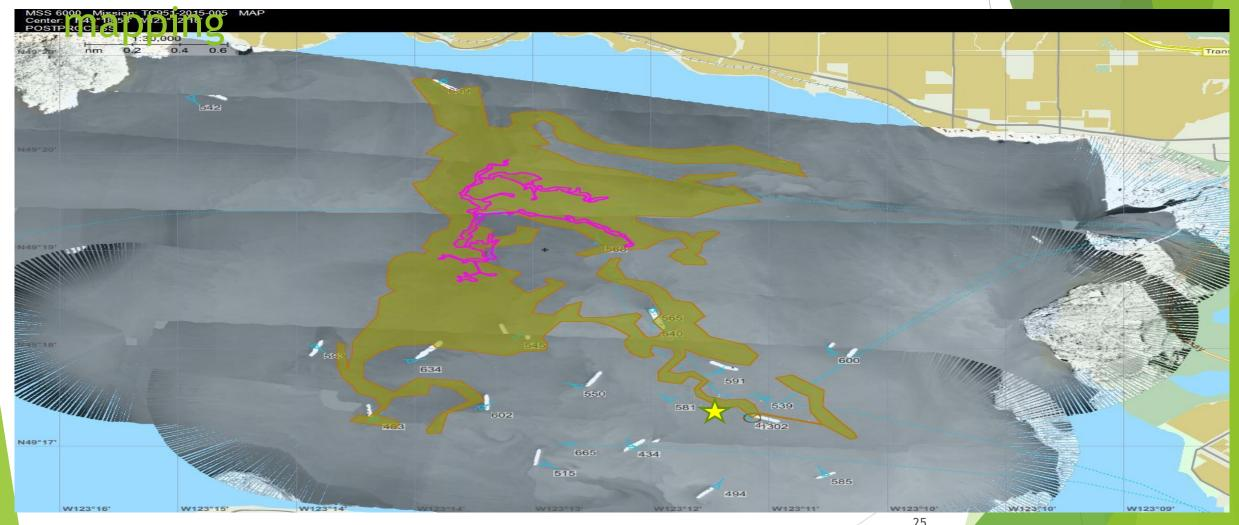


# 3. Oil Spill Documentation

- Still image
- UV all surface sheen
- ► IR thick parts of the oil



# 3. IR/UV Line-scanner georeferenced for



IR/UV used to map total surface sheen and locate/map actionable oil. Also used to estimate oil volume.

# 4. Electro-Optical Infrared (EO/IR)

Camera

#### Sensors:

- Electro-optical Wide Camera
- Electro-optical Narrow Spotter Camera
- Infrared Camera
- Laser Illuminator
- Target Identification and Analysis
- Video and still image evidence
- Livestream video to Command Centre
- Laser Illuminator allows evidence in dark hours



# 4. Electro Optical Infrared Camera EOIR (MX-15)







### Investigation and Documentation of Suspected



#### Investigation and Documentation cont...

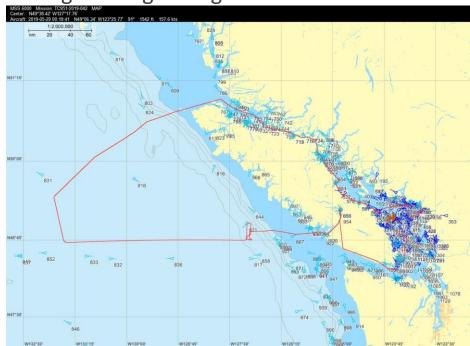


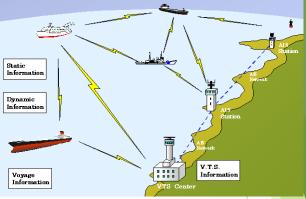


5. Map and Automatic Identification System (AIS)

Operator situational awareness

► Evidence gathering during incidents



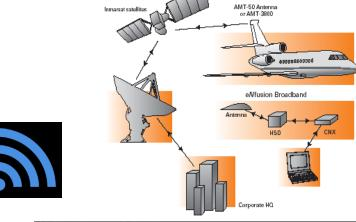


AIS of vessel and 22nm long oil spill astern of it



#### 6. NASP Communication

- Satellite communication system
  - ► Internet and email access
  - Send images and reports
  - Stream video live to partners (TVI Viewer with user name and password)
- ► Marine and Aviation VHF radios
- All comms can be recorded on the mission system
  - All radio calls to vessels are recorded





### LIVE-STREAMING VIDEO

Available to select TC and OGD staff

Requires software and login

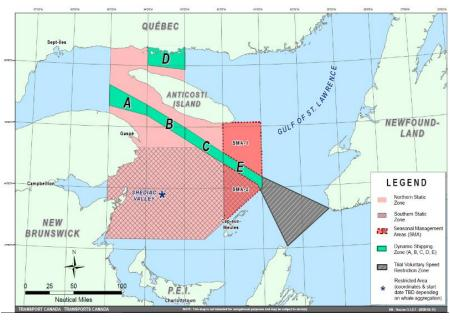
information

- Not secure
- Expensive




# QUESTIONS?

#### **NARW PROGRAM**

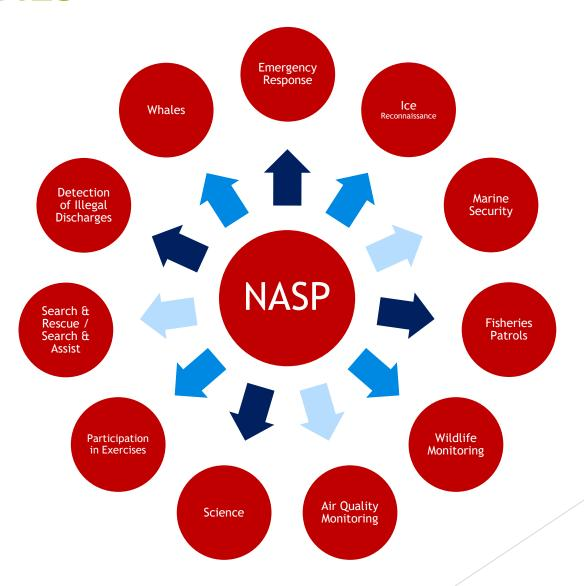







35


## **NASP ACTIVITIES**





# **FLIGHT PRIORITIES**











# FLIGHT LIMITATIONS

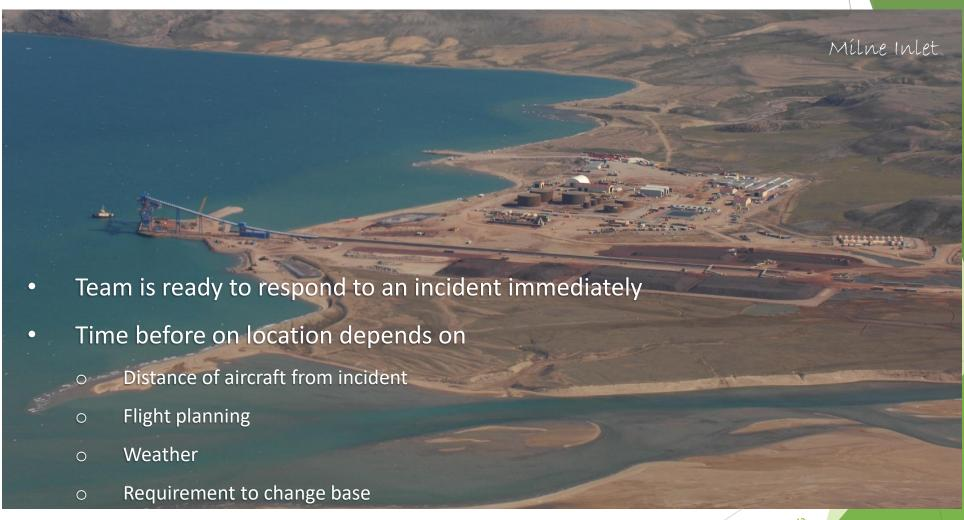


- Mod Sev Turbulence
- Mod Sev icing
  - Crosswinds
    - Max 22 kts at 90°
- Low level jets (≥50kts)
- Fog
- Accuracy of TAFs

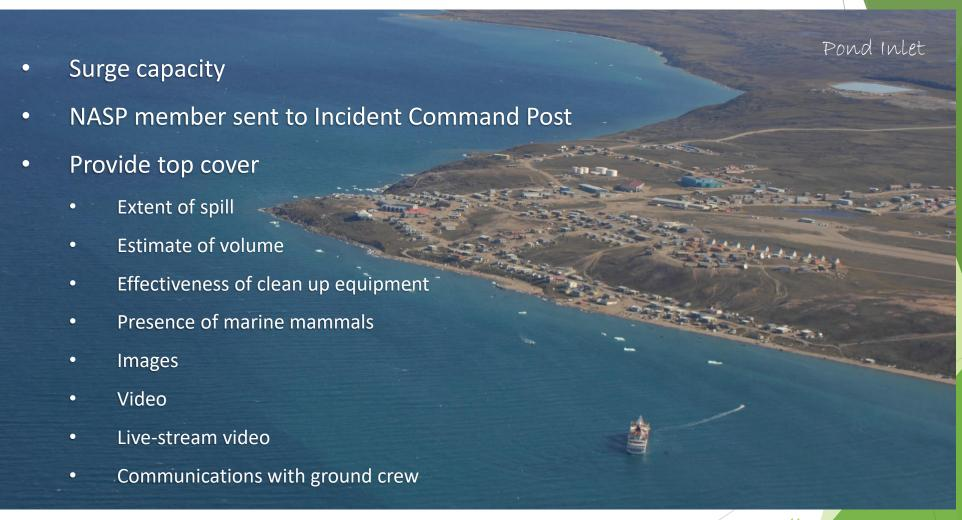
# **PREVENTION**



## **PREPAREDNESS**



# **RESPONSE**



# QUESTIONS?

## **FUTURE INITIATIVES**

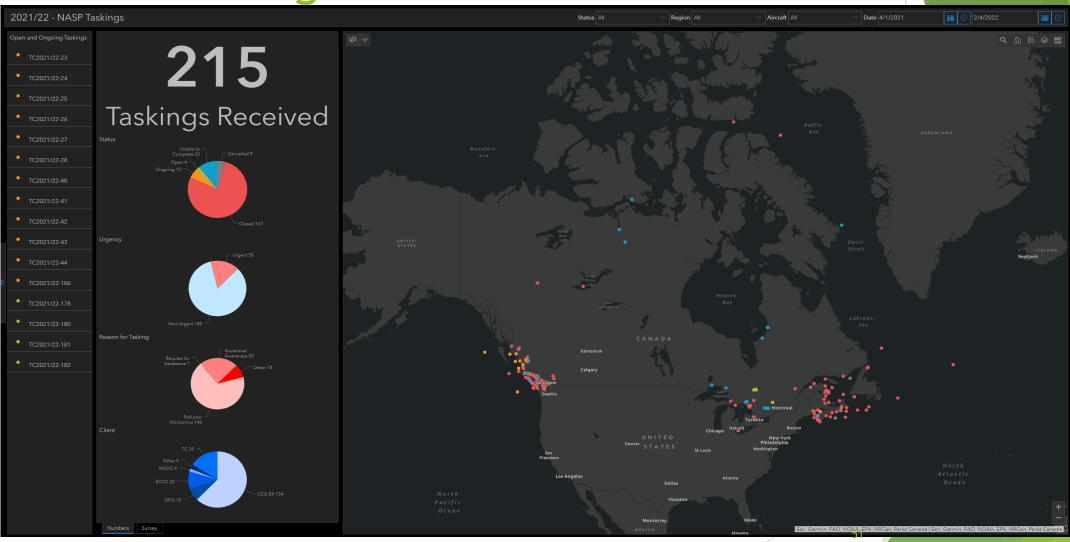


# QUESTIONS?

# YEAR-ROUND OPERATIONS



2021-22 Taskings Thus Far



### TASKING THE NASP



Region

Coordinates/locationRequested DateRequested TimeFrequency

•Reason for tasking

Asso. client file #

## TASKING THE NASP

#### NASP TASKING TEMPLATE



Please use the Coordinate Converter tab to insert coordinates then fill out the Info column below with pertinent information for a tasking request. Once filled, please copy the first two columns into an email and send to TC.SitcenHQ-CentredinterventionAC.TC@tc.gc.ca. The information will be passed along to the appropriate aircraft for consideration. Each tasking request is for 1 location only. If multiple locations are required, please send in multiple requests.

Veuillez utiliser l'onglet"Coordinate Converter" pour insérer des coordonnées puis remplir la colonne Info ci-dessous avec les informations pertinentes pour une demande d'affectation. Une fois rempli, veuillez copier les deux premières colonnes dans un courriel et l'envoyer à TC.SitcenHQ-CentredinterventionAC.TC@tc.gc.ca . L'information sera transmise à l'avion approprié pour considération. Chaque demande d'affectation ne concerne qu'un seul site. Si plusieurs emplacements sont nécessaires, veuillez envoyer plusieurs demandes.

<u>▼</u> Info	✓ Instructions EN	▼ Instructions FR
Urgency/Urgence :	Select from dropdown  Urgent: time sensitive, must be completed Non-urgent: to be completed at next availa in the area	
Department / Ministère:	Select from dropdown	Sélectionnez dans la liste déroulante
Other Department / Autre ministère:	Type if not in Department dropdown list	Tapez si ce n'est pas dans la liste déroulante ministère
Name/Nom:		
Email / Courriel :		
Phone #/N° de Tél.:		
Region/Région:	Select from dropdown; TC region to be flown	Sélectionnez dans la liste déroulante; la région de TC à survoler
Place name / Nom du lieu	If applicable	Si applicable
Coordinates (Decimal Degree Minutes)	This will auto fill from other sheet: for Crew	Ceci se remplira automatiquement à partir d'une autre feuille : pour l'équipage
Coordinates (Decimal Degrees)	This will auto fill from other sheet: for SitCer	Ceci se remplira automatiquement à partir d'une autre feuille : pour le Centre d'intervention
Reason for tasking/Besoin opérationnel:	Select from dropdown. Broad categories for tasking. Pollution monitoring: requests for overflights or potential pollution threat Situational awareness: requests for images of	pollutions signalees ou de menaces potentielles de pollution.
Other Reason / Autre besoin	Type if not in reason dropdown list	Tapez si ce n'est pas dans la liste déroulante de besoin
Details of tasking / Détails de l'attribution des taches	Detailed description of tasking and any other information. Data requirements requested, i.  Include date tasking should be completed on	e., photos, video, etc.
Asso. client file #/ N° de client asso.:	If applicable	Si applicable

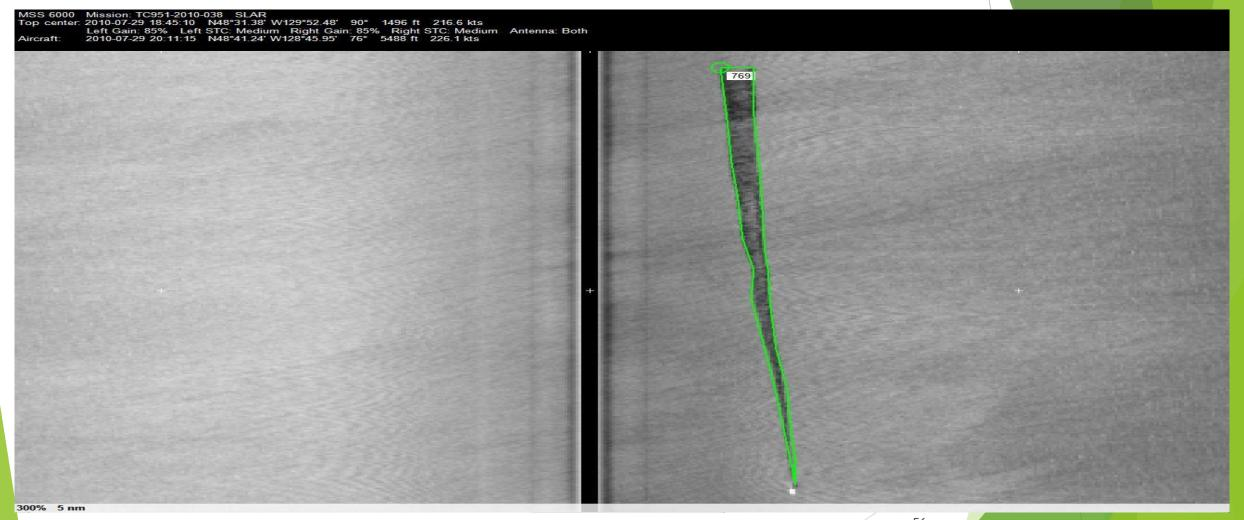


# **VISUAL DETECTION**





# REMOTE SENSOR DETECTION



# TYPES OF SPILLS BY SOURCE

**Unknown Source** 





## ANOMALIES FROM OTHER SOURCES





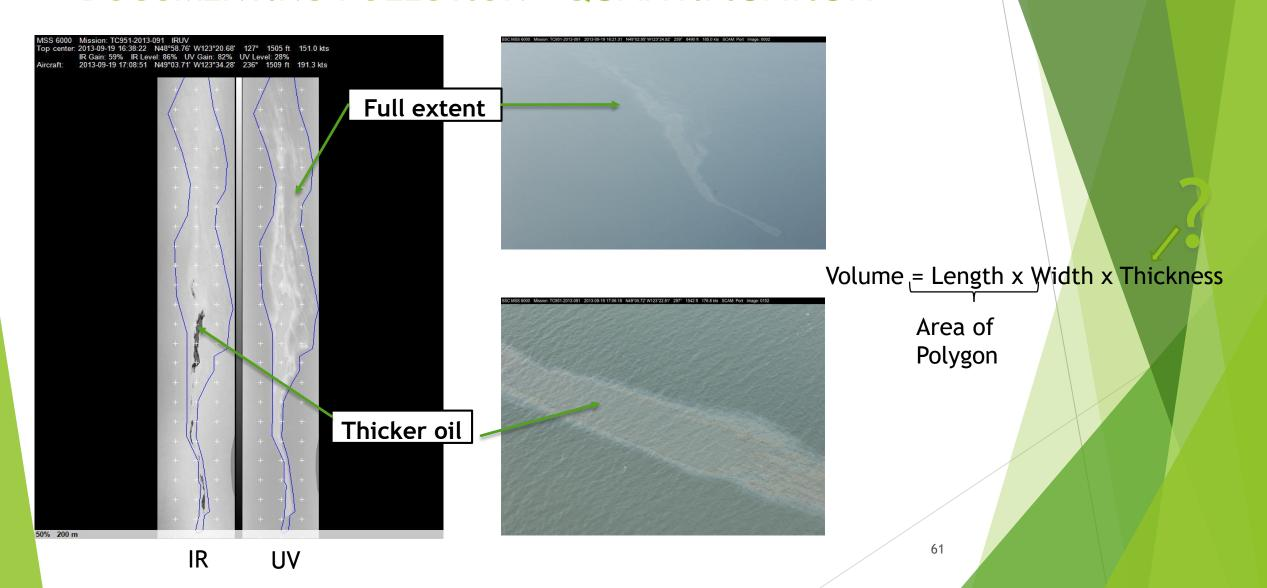


# **DOCUMENTING POLLUTION - IMAGES**




Vessel underway with pollution in its wake


#### DOCUMENTING POLLUTION - QUANTIFICATION



# QUANTIFICATION - CODING OIL









### CALCULATING VOLUME

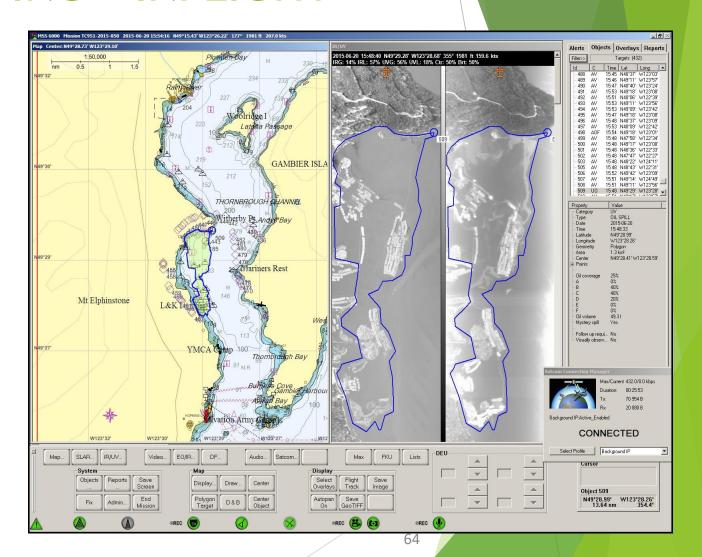
- Oil volume provided by NASP is a single conservative minimum value
- Order of magnitude estimate

Volume calculated from estimated areas of coverage and proportions of each category of oil thickness.

	OBSERVER WORKSHEET		
	DATE: TIME ONSCENE (UTC)	TIME OFFSCENE (UTC)	
		DEG/MIN/DECIMAL LATITUDE	
	GENERAL AREA:	LONGITUDE	
	METRES/FEET/NAUTICAL MILES		
5	DIMENSIONS OF SPILL LENGTH WIDTH	TTL AREA FROM REMOTE SENSORS	
	% TOTAL COVERAGE	PICTURES TAKEN AND VERIFIED.	
	PERCENT REFLECTS MORE LIGHT THAN WATER, VISIBLE ADJACENT TO BARE WATER, BRIGHTNESS INCREASES WITH THICKNESS	SHIP NAME- BRIDGE AREA SHIP'S NAME - HOME PORT UNPOLLUTED WATER AHEAD UNPOLLUTED WATER - PORT UNPOLLUTED WATER - STAR PORT SIDE OF SHIP STARBOARD SIDE OF SHIP	
	APPEARS AS A SILVERY OR GREY SHEEN ON THE WATER, THICKER AREAS HAVE A PEARLY APPEARANCE	OVERVIEW DISCHARGE FROM SHIP STAINS ON HULL VILDEE IN THE AREA VIDEO TAKEN AND VERIFIED	
	PERCENT FIRST COLOURS APPEAR AS Code C WARM TONES, MORE	WEATHER	
	BRONZE THAN YELLOW, THICKER PATCHES DEEP	APPARENT WINDS (SEA SURFACE)	
	VIOLET OR PURPLE.	DIR. KNOTS KNOTS	
	PERCENT FIRST SET OF BANDS Code D APPEARS, BRONZE-PURPLE-	PRECIPITATION	
	BLUE-GREEN. COLOURS ARE	VISIBILITY	
	PURE AND INTENSE, THICKER PATCHES BECOME MAJENTA,	CLOUDS	
	BLUE/GREEN. Code E	AIRCRAFT	
	REDUCTION IN PURITY OF COLOURS, RICH TERRA-	ALTITUDE (FT-ASL)	
	COTTATURQUOISE, PROGRESSIVELY DULLER.	AIRCRAFT WINDS AT ALTITUDE	
	PERCENT ANY COLOUR IS MERELY A	DIR. KNOTS	
	TINT IN LIGHT. LIGHT AND DARK ALTERNATING BANDS	CALCULATED OIL VOLUME	
	NOTES:		

### MAPPING AND REPORTING - INFLIGHT

- Oil Volume Estimate
- Oil Categories
- Location of the oil
- Area of coverage
- Thicker parts of the oil



# **REPORTING - INFLIGHT**





NASP + SPILL RESPONSE

### INCIDENT REPORTED TO NASP TASKING

Assessed

- CG Environmental Response Officer assesses report
- If required, submit tasking request to TC
   Situation Center

- NASP receives tasking from TC Situation Centre
- Conducts overflight if able

**NASP Tasked** 



Pollution Reported





# ASSESS TASKING TO FLIGHT PRIORITIES



1 - Search and Assist

2 - Emergency Response

3 - Client Centred Immediate Action/ Response

4 - Routine Patrols

5 - Special Requests

### NASP PROVIDES

#### Situational Awareness:

- ▶ Still images of the scene
- Live and recorded video of the incident
- Extent of the spill (maps
- Resource deployment (i.e. booms, vessels)
- ► Effectiveness of the boom



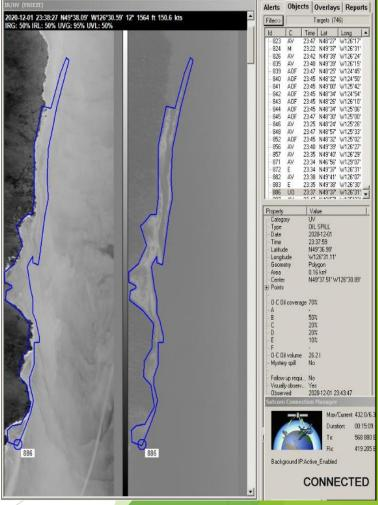


### NASP PROVIDES

# Pollution Incident Images and Mapping including

- Polygons for location and drift analysis
- Oil volume
- Recurrent overflights to report changes in the incident





## NASP PROVIDES

- Oil spill polygons can be in GIS formats
  - ▶ kml
  - .shp (shape)
- Attributes of the polygon included (i.e. volume, oil categories)



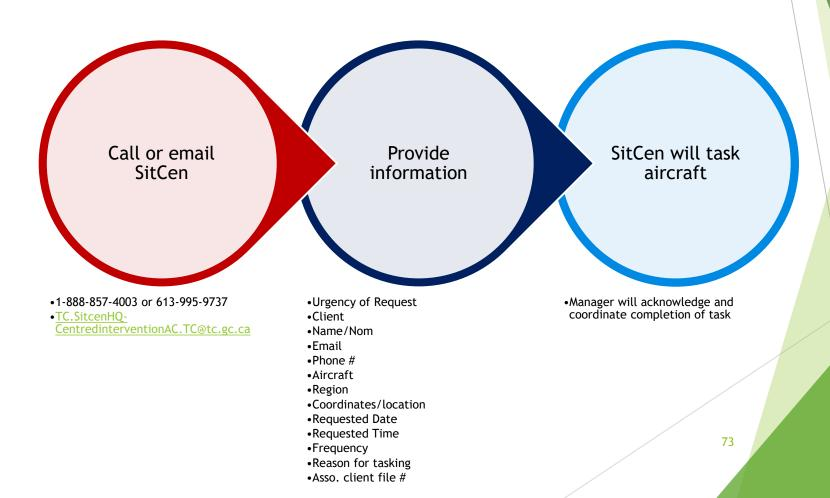
### NASP IN ICP

NASP Surveillance Officer deployed to Incident Command Post:

- In Operation section Air Ops
- To Coordinate overflights
- To receive and interpret images and video
- Be available to answer questions about reports and imagery



# TASKING THE NASP



# LINKS

- ▶ 2019 NB flood
  - ► GOC <a href="http://www.arcgis.com/home/webmap/viewer.html?webmap=b78e686004e6430f977ae0d81f50735d">http://www.arcgis.com/home/webmap/viewer.html?webmap=b78e686004e6430f977ae0d81f50735d</a>
  - ► NRCAN http://nrcanrncan.maps.arcgis.com/apps/webappviewer/index.html?id=9c53590266a54e7585a8992917a9ff52



# **COLLABORATION**

How can we support one another better on the intelligence side of things?



# **QUESTIONS?**

#### Jan-Andrej Skopalik

Regional Manager (Atlantic),
Intelligence, Reconnaissance and Surveillance
jan-andrej.skopalik@tc.gc.ca
506-851-7340





